UNIDLATA 165 Reproduction of this document in y AF-WP-1-29 MAY 53 5M in part is prohibited except with URITY CLASSIFICATION REPORTS CONTROL SYMBOL permission TYPE OF REPORT RDB PROJECT CARD DD-RDB(A)48 New Project 1. PROJECT TITLE 2. SECURITY 3. PROJECT NUMBER (SECRET TITLE) ELECTRONIC RECONNAISSANCE SUB-SYSTEM FOR ARS, WS117L. SECRET 1760 4. INDEX NUMBER 5. REPORT DATE (UNCLASSIFIED TITLE) SUBSYSTEM F, WS117L 2 - 1172 April 1957 6. BASIC FIELD OR SUBJECT 7. SUBFIELD OR SUBJECT SUBGROUP 7A. TECH. OBJ. SA-9A, 9B Stategic Air Warfare System 48-Electronic Countermeasures 10, IO-9 147L 8. COGNIZANT AGENCY 12. CONTRACTOR AND/OR LABORATORY CONTRACT/W.O. NO. Air Research & Development Command 9. DIRECTING AGENCY HQ ARDC, WDD Lockheed Aircraft Corp. AF04(647)-97 OFFICE SYMBOL TELEPHONE NO. Seę 217 li r WDTR Êxt 1343 10. REQUESTING AGENCY 13. RELATED PROJECTS 17. EST. COMPL. DATES HQ USAF RES. WS-1171 1961 DEV. -1962 11. PARTICIPATION, COORDINATION, INTEREST TEST 1965 USAF/AMC-P OP. EVAL USN/CNO-I SAC-I USA/C/S-I 14. DATE, APPROVED ADC-I OTHER/CLA-I 374M/ Prev. ATC-I 57 i 633M 15. PRIORITY ATIC-I 16. 58 1200M APGC-I A(Missiles) 59 4500M 1A 19. 60 4500M 61-65 13000M TOTAL 24207M This is the initial report on this project 20. REQUIREMENT AND/OR JUSTIFICATION _{Ark} 5200.10 AUTOMATICALL Electronic reconnaissance using ground, shipborne or conventional airborne stations is seriously limited in penetration beyond the borders of the Soviet Bloc. The Advanced Reconnaissance System will provide a satellite vehicle from which electronic intelligence information may be obtained from signal sources located well within the borders of the Soviet Bloc. Although the peculiar environmental conditions and operational circumstances will affect DOWNGRADED A INTERVALS: NOT A DECLASSIFIED DOE the quantity and quality of the signal data obtained, it is expected that ample intelligence will be derived to justify the effort. The development of an electronic reconnaissance subsystem is necessary because existing systems are not capable of operating unattended in the environmental conditions which will prevail in the satellite nor are they capable of performing the desired functions for the volume of traffic anticipated. The intelligence provided by an electronic reconnaissance subsystem from a satellite vehicle is expected to augment the information available from existing sources. Data may also be obtained which will provide guidance in the direction of other intelligence gathering efforts. This subsystem will provide knowledge of Soviet military build-up, preparedness, capability, possible intent and approximate distribution of certain types of weapon and defense systems 22. RD3 SN CN IC & P С. x. 1.

Approved for Release: 2017/08/17 C05099740

AT 12 YEAR DDVMM5610

Ĩ

3 1

Approved for Release: 2017/08/17 C05099740


16

OF

PAGES

PAGE

2410



SECRET TITLE: ELECTRONIC RECONNAISSANCE SUBSYSTEM FOR ARS, WS117L 2 April 195 (UNCLASSIFIED TITLE) SUBSYSTEM F, WS117L Proj 1760

It will also provide indications of Soviet military and technological progress.

21.a. Brief and Military Characteristics

The Electronic Reconnaissance Subsystem will be capable of detecting, measuring and processing electromagnetic signals emanating from areas of interest.

The equipment will gather information describing the signal parameters and location of unknown emitters. Each flight will attempt to accomplish a predetermined intelligence mission. Information received by the ferret subsystem will be stored for subsequent re-transmission to the ground data link. Ground analysis and data reduction will be performed with the received data.

b. Approach

Ferret equipment will be designed to satisfy requirements based upon considerations of the electronic intelligence objectives of the United States that may be satisfied by a satellite reconnaissance system. Design and development of the pioneer equipment can be initiated immediately in order to obtain some intelligence data as soon as possible. Study must proceed simultaneously to establish the intelligence requirements for later missions and to develop the specialized equipment needed. In all cases, the equipment will be designed to satisfy certain specific intelligence-gathering missions.

Initial configurations of the equipment will gather data of primary intelligence importance available to a satellite reconnaissance system. The equipment will be capable of identifying the presence of known signals and unknown signals within each of several frequency bands. Accuracy of information concerning frequency and ground location may be sacrificed to optimize intercept probability.

Later configurations of the equipment will be tailor-made to perform specific intelligence missions. Improved accuracy will be provided for measurements such as ground location and signal parameters.

The physical environment will present several major problems to be overcome. These effects include shock, vibration, cosmic and nuclear radiation, meteorite collision, micrometeorite errosion, and low pressure. Other problems include: (1) obtaining a long-life power source, (2) providing equipment with high reliability in unattended operation, (3) designing antennas which have the desired beamwidth, gain and size characteristics, (4) determining the optimum settings for signal thresholds, bandwidths, etc., and (5) meeting payload restrictions.

-CONFIDENTIAL

Approved for Release: 2017/08/17 C05099740

2 OF 16

DD Form 613 (cont.)

210-57-01141

SECRET TITLE: ELECTRONIC RECONNAISSANCE SUBSYSTEM FOR ARS, WS117L (UNCLASSIFIED TITLE) SUBSYSTEM F, WS117L

2 April 1957 Proj 1760

c. Subsystem Tasks

(1) (a) Task 39822. Pioneer Ferret Reconnaissance Equipment.

 (b) Contractor. Lockheed Aircraft Corporation Sub-Contractor: Not Determined Task Advisor: Lt W. Kram, WCLR, WADC

(c) Objective. The Pioneer configuration will gather basic intelligence data about two types of signals:

<u>1</u>. Known signals - Signals whose basic parameters match certain known patterns.

2. New signals - Signals whose basic parameters deviate significantly from known patterns.


(d) Approach. Knowledge of the characteristics of various Soviet signals will be used to design a portion of the equipment for maximum probability of intercepting known signals. Sufficient accuracy must be maintained in measuring the basic signal parameters to permit sorting of known signals from unknown signals. Equipment will meet the requirement of determining the approximate geographical locations of known signal types and determining the existence of new signals in certain bands where emitters are suspected.

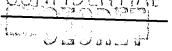
Other portions of the equipment will use broadband antennas and receivers to permit the monitoring of selected bands where activity is presently unknown. Only the presence of signal activity within each of several broad bands, and perhaps a rough measure of certain parameters will be indicated. Accuracy of information concerning frequency and ground location will be sacrificed to optimize intercept probability.

(e) Characteristics. The ferret subsystem will be capable of receiving pulsed signals with the following priority:

Priority	Band	RF Precision	Spatial Accuracy
1	 (S) 2.6-3.1 Kmc/S (L) 0.65-1.3 Kmc/S (X) 8.3-10.1 Kmc/S (C) 3.9-6.2 Kmc/S (K) 14.0-17.0 Kmc/S 	+ 9%	<u>+</u> 50 mi
2		+ 33	<u>+</u> 100
3		+ 10	<u>+</u> 50
4		+ 23	<u>+</u> 100
5		+ 10	<u>+</u> 100

The equipment having priorities 1 and 3 will intercept two large classes of known enemy radar. The other equipment will have high intercept probability in order to detect the existence of new signals.





SECRET TITLE: ELECTRONIC RECONNAISSANCE SUBSYSTEM FOR ARS, WS117L (UNCLASSIFIED TITLE) SUBSYSTEM F, WS117L

2 April 1957 Proj 1760

The preliminary analysis of the signal which is to be accomplished aboard the satellite will require circuitry which is well within the state-of-the-art. Each frequency band of interest will be allotted a recorder channel. Time also will be recorded in synchronism with the signal information. Recorded data will be such as to permit a 10 Kc bandwidth for each recorder channel. Measurements will be made of the following parameters:

- 1. Radio frequency
- $\overline{2}$. Ground location
- 3. Pulse repetition frequency: 50-5,000 pps + 10%

<u>4</u>. Signal pulse widths in three categories: 0-0.5 microseconds, 0.5 micro-seconds - 5 micro-seconds, and above 5 micro-seconds. These categories will be indexed into three pulse widths for pulse width sorting.

Playback and transmission of the data to the ground will be accomplished by a telemeter link. The telemetry output on the ground will be stored on magnetic tape for subsequent analysis and reduction.

Ferret subsystem functional control will be provided by an interval-indicating programmer which will be re-set by command from the ground after each transmission period.


(f) Test and evaluation. Of prime importance to the success of the project is the specification and implementation of rigorous environmental and operational testing for all components and assemblies. All portions of the system will be evaluated both individually and as an integral part of the complete system.

(2) (a) Task 39823. Advanced Ferret Reconnaissance Equipment

(b) Contractor. Lockheed Aircraft Corporation Sub-contractor: Not yet determined Task Advisor: Lt. W. Kram, WCLR, WADC

(c) Objective. The Advanced configuration will be designed to overcome some of the limitations of the Pioneer equipment. The Advance Configuration will be capable of determining with greater accuracies such details as ground location and signal parameters.

(d) Approach. Parameters and accuracies will be established by correlating state-of-the-art techniques with the current intelligence knowledge and desires. Based on the results of the Pioneer evaluation, reconnaissance will be extended to additional portions of the frequency spectrum and to geographic areas of interest.



PAGE 4 OF 16

240-57-01141

SECRET TITLE: ELECTRONIC RECONNAISSANCE SUBSYSTEM FOR ARS, WS117L 2 April 1957 (UNCLASSIFIED TITLE) SUBSYSTEM F, WS117L Proj 1760

Approved for Release: 2017/08/17 C05099740

(e) Characteristics. The Advanced configuration will be composed of two types of receiving equipment. The first type will accomplish the purpose of obtaining more accurately the radio frequency and other electrical properties of the signal. It will consist of a frequency-scanning receiver capable of permitting PRF analysis to within a few per cent. The second type will accomplish improved locational accuracy. It will consist of fixed, tuned receivers of limited bandwidth capable of utilizing more sophisticated direction-finding techniques. Both types of receiver equipment will require research and development programs which should be started during 1957.

Data analysis for the Advanced equipment will be similar to the Pioneer except that more pulse width categories shall be considered. Amplitude quantizing will be required to permit scan patterns to be analyzed and to permit null detection direction-finding systems to be employed.

Telemetering, programming, and ground analysis shall be similar to that employed in the Pioneer configuration.


- (3) (a) Task 39824. Surveillance Ferret Reconnaissance Equipment
 - (b) Contractor. Lockheed Aircraft Corporation Sub-contractor: Not yet determined. Task Advisor: Lt W. Kram, WCLR, WADC

(c) Objective. To provide answers to specific intelligence requirements in the radio frequencies of known or suspected enemy activity by means of the satellite ferret reconnaissance vehicle. Surveillance equipment will be tailor-made to provide a capability of performing specific intelligence missions.

(d) Approach. On the basis of previous satellite reconnaissance data and national intelligence objectives, continuing refinement and sophistication of equipment and techniques will be performed. Frequency coverage and measurement accuracies will be extended as required.

(e) Characteristics. The Surveillance equipment will utilize previously developed ferret equipment and techniques where applicable to the mission to be performed. Equipment also will be made available with a capability for identifying VHF and UHF communications, such as may be used in long distance scatter propogation links. Parameters and accuracies of measure ment will be determined by intelligence requirements and the current state-ofthe-art in electronic techniques.

Telemetering, programming, and ground analysis should follow the lines of action of the previous ferret systems where applicable. Continuing analysis of the equipment capabilities and the intelligence objectives is essential to insure that specific missions can be attained, and that critical development areas are delineated



SECRET TITLE: ELECTRONIC RECONNAISSANCE SUBSYSTEM FOR ARS, WS117L 2 April 1951 (UNCLASSIFIED TITLE) SUBSYSTEM F, WS117L

Approved for Release: 2017/08/17 C05099740 UNNAULTA

Proj 1760

d. Other Information

Work of a similar nature is currently being carried on for groundbased and airborne reconnaissance systems. However, the restrictions on size, weight, reliability, and operating environment are unique to this system and preclude usage of equipment not specifically designed for a ferret satellite. Because of specialized capability required it is planned that the majority of this subsystem will be developed by a suitable subcontractor to Lockheed Aircraft Corporation.

e. Background History

Studies have been made as long ago as 1947 by Project RAND of the Douglas Aircraft Co. to determine the problems and feasibility of launching an earth satellite and the tactical considerations relevant to an earth satellite. Recent studies of the feasibility of a satellite reconnaissance system were completed by Lockheed Aircraft Corp., G. L. Martin Co., and Radio Corporation of America.

f. Future Plans See Text

g. References

Quarterly and Final Reports on Contracts:

AF33(600)3104 AF33(616)3105 AF33(616)3106

Project RAND, Douglas Aircraft Co. reports RA-15021 through RA-15028 and RA-15032.

h. Signature and Coordination Block:

William U. Groeticke

WILLIAM O. TROETSCHEL Captain, USAF Project Engineer

FREDERIC C. E. ODER Colonel, USAF Asst. for WS117L

PAGE 6 OF 16

242-57-0114/

				.U	111		<u> </u>	<u></u>	-														·,						-	
	,							- 7		4	-																			
1.	øyn magenyapen, er van er gesaat dy gemeente	R &	D SC	снес				4 -1 6 -2.		<u>.</u>	1	• • • • • • • • • • • • • • • • • • •		یر میں مرب ال					-		2, 1	₹E P	ORT	rs c	ONT	ROL	. SYA	4B O)	<u>.</u>	
	SYSTEM X	PRO	JEC	τ (т,	4SK] от	HER								-a					2	Apı		19	957			**********	
4. TITLE (SECRET TITLE) ELECTRONIC R WS 117L (UNCLASSIFIED TITLE	ECONNAISSAN) SUBSYSTEM	ICE S	UBS WS	YSTE 117I	MF(OR A	RS,					1	NITI		X						•	иим 17	182F	र						
SCHEDULE]	.,									CA	LEN				S			ł.								62		
TITLE	PROJECT OR		19 5		JF	lul		19 5		5 10				L	95	8	9 4	+,		50		19	60		19	6		ro c		
Subsystem F, WS117L	1760									R																E		: n		
Pioneer Ferret Recon Equip	T 39822		A							R									B			0			P			E		
Advanced Ferret Recon Equip	T 39823		A	<u></u>						R	-												Q	B		T I		p.		
																						1								
Surveillance Ferret Recon Equíp	T 39824		A							R								+							C) <u>B_</u>	C	20	a	
											 							-												
													_					_												
																						-							_	
																									 				<u> </u>	
	· · · · · · · · · · · · · · · · · · ·			•																										
				+								L.						-									+		<u> </u>	
				Ţ.									_																	
							-				-		_								_						_			
	۲۰۰۰ - ۲۰۰۰																								-			\square		
					+													-												
																									+					
								tt					المسطاد		1-															

Approved for Release: 2017/08/17 C05099740

.

ĊĸĸĸŢĊĸŢĸĸŎŎŎĬĬĬŧġŎĊŗĸġĊĬĸĸĸĸĸŶŎġŎġĿŎŢĸŢġŢġŎġŎŢġŢġŎŢŎŢġŎŢŎĬŢŎŎŎŎŎŎŎŎŎŎŎŎŎŎŎŎ	, , , , , , , , , , , , , , , , , , ,		ي دور ان در ان	يري بالدار التدل	استرتسا الإدرابي		ana ang ang ang ang ang ang ang ang ang		والمترابية وسترتب		1			ي بي من من من من	231434.JPA	999999994						2	. RI	EPC	RT	s cc	NTR	OL S	YMB	OL
		R &	D	SCI	HED	UL	E																							
Γ	SYSTEM X] PR	OJE	ст	Г	·	TASK	(<u>с</u>	отн	ER											3	. D/				10	~ ~		
					-										*****	~~~~~			~~~~~~~~~~~~~~~~~~~~~~~~~~~~~~~~~~~~~~			_				11	19	>/	-	*****
(UNCLASSIFIED TITLE) SUBS	RECONNAISS	ANCI	ΕS	UB	SYS	TEI	M FC	RA	ARS	. W	S 1	17L		IN I'								10	. N	JWB	ER					
(UNCLASSIFIED TITLE) SUBS	SYSTEM F, W	S 1	17L											СНА	NGE									÷	- 1	760)			
SCHEDULE		{	- 10 2		• • • • • • • • • • • • • • • • • • • •	· • · · · · · · · · · · · · · · · · · ·					ىۋىر ئەسىبىي .			ALE		A 🖸	VE	A D 3												
SCHEDULE			19	·····		1		,	19	6	2				_ 14 (.2)		64			1	196		1	19			19		TTO	CON
TITLE	PROJECT OR TASK NR				ND	-	FM	1 1				ON			FM						2			2	-	4 1	<u> </u>	3 4	·	2 3
Subsystem F	1760		+-+	Ť	<u> </u>	۲,		1-6		+		+	+	1-1-		f^{-}		Ť	+	+	E		+	F+		+	+-+			
Jubsystem r	/_6U		++						2	+								-+-	+-	+	J		+	<u> </u> +		-+-	++			
۹۹۹۵۰۰۰۰۰۵۵ (۱۹۹۹) ۹۹۹۵۰۰۰۰۰۰۰۰۰۰۰۰۰۰۰۰۰۰۰۰۰۰۰۰۰۰۰۰۰۰۰						-		┼╾┼╴		+				t		++		-+		+-1	K		+	 +		+	++			
			+	-+-						$\uparrow \uparrow \uparrow$			+	╋╼╍┼╸		┼─┤				1			+				++			
ioneer Ferret Recon Equip	T-39822		$\uparrow \uparrow$;			††-		1		-				-	+	F+		-+	+		i	
			+	+-				1	~					t-i-									-				+-+			
n er den en 1 996. 1993 bille han 1886 bille after a genegenerenden ein volgo verbenden volg den de den einen sog after an den de								-		$\uparrow \uparrow$			1			1-1			1				-	TT I		1	TT	1	FT-	
	1999 - 1994 - Synamiae Santo, na 1995 - Say an anna fa Santon a Santo 1												1			\top			1				-		-		11	***		
dvanced Ferret Recon Equip	T-39823		\uparrow		1			i T	E ^I	1			1	t T	T	†††	f	1	-				1	TT 1	1	-	TT			
								T i	T												·	T		T T	-	1				
									K	T												-	1			T	$\uparrow \uparrow$			
								·																						
urveillance Ferret Recon	T-39824								p												E									
Equip																			_	_	J									
																					K									
a na ang ang ang ang ang ang ang ang ang	***					ļ	L						1								_	_	1							
		<u> </u>						h				~		-						4	-			hand	unde		4			min
EY:	*	ļ				ļ	ļ			+		<u></u>		╞━╞						<u> </u>				\vdash			┯┿		└── ├-	
A - Contract awarded								-					-			+-+								┝╍┝			┿		┟╼╍┟╸	
3 - Fabrication of developm																+					-+-			┝─┤			┿╍┿		┝──┝	_ <u> </u>
C - Development model fabri	cation comp	let	ed	<u>(</u> P	rot	:ot	<u>ype</u>	11	<u>1gn</u>	$\frac{t}{1}$	rti	<u>cle</u>	<u>}</u>		_					┨╼┥			+	┝━╇		+-	┿┽			_ _
D - End of contractor compl	lance te 1	<u>rie</u>	or	de	vei	<u>pp</u>	ment	<u> m</u>	ode	+-{	ACC	:epta	anc	<u>e 1</u>	<u>res</u>	<u>t) </u>				┥╼┥			+	⊢ +			++	'		
) - Ground Test starts	611.1.1. (0						<u> </u>	\vdash		╆╌┽		┿┿╸	+	┟╍╌┼╸		┼─┼	-+			+-+				┍╾┾		+	┿	!	;	
P - Integration with first	clight (Con	<u>pue</u>	719	n	<u>or</u>	βŗ	punc		est	+		+	-	┝─┼╸			_			+		_	+	-+	+		┝	!	 	
- Completion of functiona				10	pme	nc	1100	e.I	<u> </u>		mor	iscra	are	<u>+ 98</u>	ina	714	ᆦ	¥ -	LAI	TE	rµ	Цí	<u>\$h</u>	÷f	es	<u>t </u> _£	(pp)	cov	1)	
I - Preparation of procurem	A selection when a sector back for the sector of the	1212		$\left - \right $		+		┟╍┟		+		$\left \right $		┢━┝-		┝─┝				+				\rightarrow			┢┼			+-
C - Production Engineering	and a second s	+	+	\vdash		+						+	+	$\left - \right $		$\left - \right $	-+			+-+		-+		-+-	-+-		┝┼		_	
<u>) - Design studies complete</u> R - Engineering Analysis Re		t-		┝─┼	-	+		┼─┼		++		+		┢──┝		╞╍┼	-+-			1			+-+				┢┷╋			+-
v - nogineering Analysis Ke		+!		┟─┼			<u>├</u> ─- ─-	┼─┼				+-+-				- +	\neg			┼─┼				-	+		┝┼			
		┼╍┝╍				+		+-+		+		++-			-+	 			- <u> </u> -	+			+-	-+	+	+	++			
	ł	1 1	1 1	ş 1	- 1	\$																								

ł,

1.		ifninnindo <u>r (frank</u> ilinn)allinnin, <u>fran</u> ti sinov	n Mageri ang ing kang na kang n Mang na kang na	star-serriteirise.constateiri ta baç regelititate	alan an a	Ün an anşanga gan başaşının aşanı	z manjandanijakan dan galaga an	2. REPORT	S CONTROL S	YMBOL
	R & D	MANPOWER	ANNEX						<u> </u>	
	SYSTEM XI	PROJECT [] OTHER			•	PAGE 1 3. DATE	0F 1	PAGES
4. UNCLASSI	FIED TITLE	· · · · · · · · · · · · · · · · · · ·			5. INITIAL			6. NUMBER	1 1957	1917, 1927, 1947, 1947, 1947, 1947, 1947, 19 47, 1947, 1947, 1947, 1947, 1947, 1947, 1947, 1947, 1947, 1947, 194
SUBSYSTI	EM F, WS 117L				CHANGE			1760		
ORG	8.	9. TYPE	10. ACTUAL	11.		PROJECTE	www.unicolation.com.unicolation.com	· · · · · · · · · · · · · · · · · · ·		
COMP CODE	ORGANIZATION TITLE	ORG	MAN-QTRS LAST QTR	FY AVAL	19 57 RORD	FY AVAL	19 58 RQRD	FY 1959	FY 19 60	TO COM
WDTR	WS 117L Project Office, WDD	R	0.5	0,5	1.0	0.5	1.0	2.0	2.0	· /
WCLR	Aerial Reconnaissance Labora-			P	ar ar an					
	tory, WADC	R	0.5	0.5	1.0	0.5	1.0	1.0	1.0	*
						×	•			
						4				
	TOTAL:	-	1.0	1.0	2.0	1.0	2.0	3.0	3.0	*
	TOTAL MANPOWER DOLLARS		1,820	7,280	14,560	7,280	14,560	24,840	24,840	124,20
		а								
	*Indicates continuing re	quirement						-		•
								Name of the second second		
			PHNEH							

·


Approved for Release: 2017/08/17 C05099740

ĬĸţġŎĬġŎġŎŎŎĸĸŦĬĸĸĸĸĸĸĸĸĸĸĸĸĸĸĸĸĸĸĸĸĸĸĸĸĸĸĸ		dalahi daritin diritera		- Le la	, U	0 of Truck Tarabana	uitahi shumiyo ta'amay	nimenja dinato piaz a	nm.gadppdompnd	mataglamgtugata	ىرىمەر يېزىنى بىرىكى بىرىك بىرىكى بىرىكى	-	-		Aundara ma Matala ana mandar	சாமார்கியில்களில்
•												2. REF	PORTS CO	ONTROL	SYMBO	L
			DNTRACT F	UNDS ANNE	ΞX							PAGE		OF		GES
	SYSTE	MX	PROJECT	TASK 🗌	Το 🗌	HER						3. DAT		**********************		
, nan a manufa siyahaya da yaan daba sanang da kumu ang ang sa sa siyah sa sa sa sa sa sa			ﯩ ﯩﻠﯩ ﯩ	af jefficet og i segne og generalise som en generalise som en generalise som en generalise som en generalise s	an a		-		·	والمراقع والمرافع المراجع	teliona da telio de la company	2 Ap	ril l	957		
(SECRET TITLE) ELEC (UNCLASSIFIED TITLE)	CTRONIC SU SUBSYST	JBSYSTI TEM F,	EM FOR ARS WS 117L	, WS 1171	J			" INIT	NGE			0. NUM	1760			
ITEM	*PR'OJ OR	9. END ITEM	CONTRACT	11.	12PREV	YRS	^{13.} FY	57	14. FY	58	^{15.} FY	59	16. FY	60	1770 0	OMPL
	TASK NR		NUMBER	BP\$N	600	OTHER	600	OTHER	· 600	OTHER	600	OTHER	600	OTHER	600	OTHER
Subsystem F, WS 117L	1760	E	AF04(647) 97	- 2-117	374M		633M		12001		45 0 0M		450 0 М		130001	
			P-100	Funds:								350M		23001	Ĩ	11500
			P-200	Funds				30M		6 0 0M	-	6 0 0M		4000	l	10 0 0
										-						
							-									
		SUBTC	TALS:													
			P-600		374M		6 3 3M		1 200M		4500	ท	4500N		1 30 00	м
			P-100									350M		23001	,	11500
			P-200					30M		5 0 0M		600M	-	40011		1000
- -		,														
		-														i
TOTAL			1		374		633	30	1200	600	4500	950	4500	2700/	2000	22500

Approved for Release: 2017/08/17 C05099740

×	adiana alkana ang ang ang ang ang ang ang ang ang			ANFID		₩₩₩₩₩₩₩₩₩₩₩₩₩₩₩₩₩₩₩₩₩₩₩₩₩₩₩₩₩₩₩₩₩₩₩₩₩	redati Adatan Juma na akamana	an a	2. REPORTS	CONTROL S	.BOL
	•		COST ESTI		PITULATION K 🗌 отне				PAGE 9. DATE	0F	PAGES
SUBSYST	ED TITLE EM F, WS 11/	L		annaithe an t-annaichte an t-annaichte an an		مەيىسەر. يەرىۋىغا ئىلەر ئىلەر يەرىپىلەر ئىلەر يەرىپىلەر يەرىپىلەر يەرىپىلەر يەرىپىلەر يەرىپىلەر يەرىپىلەر يەرىپ ب	S. INITIAL	D	2 Apri 6. NUMBER 1760	1. 1937	4,004,004,004,004,004,004,004,004,004,0
	ITEM		S YEARS	B. FISCA	L YEAR 57	C. FISCA	L YEAR 58	D. FISCA	L YEAR 59	E. TO CO	MPLETE 6
		600	OTHER	603	OTHER	600	OTHER	600	OTHER	600	OTHER
	A. TOTAL	374M		633M	30M	1200M	600M	4500M	950M	17500M	152001
ONTRACT	3. AVAILABLE	374M		633M			· ·	· ·			
	C. NEW REQ				30M		600M	4500M	950M	17500M	152001
•	A. TOTAL										1
WATERIEL	B. AVAILABLE	are est over the second third in a gradient fill the	Turgetingupensen jakgegange ette ernyanen der aggeben								
	C. NEW REQ							· · · ·			
FACILITIES	5					And a second					
5 ° 					ĸĸĸŔĸġĸġĸĸŢġĸĸĸġŊŊĊŢŔĸġŊĬŊĿŢĊĸŊĬŢĹĸŎĸĬĸĬŎŊĊŎŎĿŢĬĬġ	ruf venene verühigteleftigteimetenbr	») ydany yto arrend a new paantar adamsaa		, 1999, 1999, 1999, 1999, 1999, 1999, 1999, 1999, 1999, 1999, 1999, 1999, 1999, 1999, 1999, 1999, 1999, 1999, 1		
MANPOWER	t	1.8	3M	14.6	5M	14	.6M	24.	. 8M	149.	OM
TRAINING		Not Ap	plicáble	and a second and a s							
2. TEST (TE	1A S	Not A _I	plicable								
J. TEST SUP	PORT AIRCRAFT	Not A	plicable		999			2 2 2 2 2 2 2 2 2 2 2 2 2 2 2 2 2 2 2	9-5 - 1189189-119-119-119-119-119-119-119-119-		
٨.			}		-					1	1
SUBTOTA	1L	374M		633M	30м	1200M	600M	4500M	950M	17500M	152001
TOTAL		375.8M		67.	1 GM	1814.6	M	5474	. 8M	3284	9.0M

Approved for Release: 2017/08/17 C05099740



Subsystem F - ELECTRONIC RECONNAISSANCE

Tab 1 - General Design Specification

I. General

A. Statement of the Problem

An earth satellite would provide a platform from which hitherto inaccessible portions of the Soviet Bloc nations could be subjected to surveillance of various types. The problem for the ferret subsystem is to design equipment which will overcome the severe environmental and payload restrictions and which will obtain such data concerning electromagnetic signals as will provide the maximum possible intelligence information.

B. Approach

The design of a system to obtain electronic reconnaissance information from a satellite vehicle requires the sub-division of the over-all effort into missions. These missions must then be ordered in priority such that, in general, the most useful information will be obtained first.

Equipment design may then be optimized for each mission and separate equipment may be designed for each if necessary. The ordering of missions should be such that information obtained from early missions will provide guidance in the design of equipment and establishment of objectives for later missions. In every case, the missions will be predicated upon intelligence needs and not necessarily upon equipment availability.

The general procedure must be as follows: .

1. Define intelligence objective.

2. Determine which objectives can be best met by satellite reconnaissance.

3. Determine parameters and accuracies required to meet objectives.


4. Specify and develop equipment compatible with the physical environment that is within the state of the art to receive, detect, analyze and record the measured parameters within the desired accuracy, such as:

a. Antennas.

b. Receivers

c. Analysis and Recording Systems

d. Programmer requirements



Approved for Release: 2017/08/17 C05099740

PAGE 12 OF 16

Tab 1 - General Design Specification (cont.)

C. Expected Results

1. Will provide an initial electronic reconnaissance system that is compatible with the physical environment, and that will yield useful intelligence data.

Approved for Release: 2017/08/17 C05099740

ID

2. Will determine where the state of the art must be advanced (and physical limitations overcome) to satisfy all intelligence requirements placed on this sub-system.

II. Description

A. Intelligence Requirements

The reasons for preferring S-band are that, first, it is known that there are many signals in this part of the spectrum which can be used as calibrating or test signals and in effect give notice that the whole equipment is functioning. Second, there is every reason to believe that the national intelligence effort will benefit from knowing that there are signals in S-band from geographical areas that are now inaccessible to us. There is no point in using the satellite to record signals from satellite border areas, or along the China coast since adequate coverage is given by other collection methods.

In the S-band it will be possible to separate EW radars such as by the difference in PRF. This ratio is about 300 to 1200. A further refinement would be the difference in scan rates if a long enough look-time were possible using the satellite. A higher PRF and a much different scan pattern could be expected for a height-finder as compared to an EW set in S-band. In other words, it is not possible to differentiate radars on S-band by frequency alone, but there should be enough other data available to make a gross identification possible. As an example, one Russian system called the believed to be in S-band, has a PRF of 2000 and a 40 rpm scan. This information should allow the analyst to separate the from other radars around such as GAGE, etc. Conversely, the GAGE, an EW set, is also in S-band with and has a PRF of the same order. The only way to identify the the GAGE would be to have collateral information (e.g., that it was being used with a height-finder).

At present, very little activity is reported in L-band (around 1000 mc) in the Soviet Bloc. However, there is every reason to believe that the Soviets will follow the U.S. example and build very high-power EW radars using klystrons that operate at 1000 mc and below. The use of MTI (moving target indicator) is facilitated at these frequencies and it is apparent that with the new klystrons, very high powers can be reached. It is possible that the Soviets will construct radars to detect large missiles and it is in the S-band and L-band that successful designs seem possible. 50X1

Approved for Release: 2017/08/17 C05099740

PAGE

13

Tab 1 - General Design Specification (cont.)

A third band of interest is the X-band of frequencies. Here we expect to find airborne-intercept, fire-control, and missile-guidance radars. This band is also being used for airport traffic-control and acquisition radar for GCA. The first search should be made from 8300 to 10,100 mc.

Approved for Release: 2017/08/17 C05099740

CAIFINFNIT

المحجو والجأة فيتواليجان تصيحت وأصدت

The fourth band of interest is the C-band. The prime reason for selecting this band is that very few intercepts have been received by ELINT collectors on this band. This fact could mean that the Soviets have no equipment operating here, or it could mean that all their C-band equipment is used deep in the interior. This information from a satellite, even if completely negative, would be of great value to the intelligence community. This band should be searched in its entirety from 3900 to 6200 mc.

The fifth spectrum portion of interest should be the K-band. There have not been any signals reported as yet on this band but there are indications that some activity will shortly appear. The United States, for example, is building many high-resolution airborne navigators using 16 kmc for an operating frequency. The first search should be from 14,000 to 17,000 mc.

If it is physically possible to place large enough antennas on the satellite, the intelligence community would benefit from intercepting signals emanating from over-the-horizon scatter-propagation systems in use by the Soviet Bloc. One of the weak points in the Soviet Air Defense system has been their poor communication system. Their warning system has depended on rather low frequency radio links because their wire system is not adequate. It is possible that the Soviets will follow the U. S. lead in scatter techniques and promote systems such as "White-Alice" and the Limestone-Thule links. This means that the satellite will have to contain equipment to intercept signals in the range from 50 to 1000 mc.


The desired parameters and accuracies were specified tentatively to satisfy certain national intelligence objectives. They are detailed in paragraph 21.c.le. of the DD Form 613.

B. Antennas

Physical limitations restrict the number of antennas on any one vehicle. Suggested antenna configurations to implement the above intelligence requirements are as follows:

l. S-band paraboloid having a bandwidth of approximately 300 mc and a beamwidth of 5° maximum. Use helical feed to receive most planes of polarization.

2. L-band helical antenna having approximately one octave bandwidth and 45° beamwidth. This will not provide a spatial resolution of 50 miles but will survey a wide territory for new signals.



Approved for Release: 2017/08/17 C05099740

PAGE 14 OF



Tab 1 - General Design Specification (cont.)

3. X-band antenna having approximately 500 mc bandwidth and 3° beamwidth, probably a paraboloid with helical feed.

4. Antennas for other bands to obtain indications of activity; i.e., horn at K-band, large helix at VHF.

C. Power Supply

The only type of power supplies expected to be definitely available and proven by the time of the Pioneer system will be primary batteries. Weight of the best available will be in the order of 1800 pounds for a capability of 200 watts for 20 days continuous operation. Availability of the radio isotope power supply with batteries will enable the use of higher power for a longer operating time but will present problems concerned with radiation damage, induced circuit noise, and heat removal.

D. <u>Receivers</u>

Power consumption keeps receiver sophistication to a minimum. If certain frequency bands are chosen, TWT (traveling wave tubes) development to produce a suitable tube with permanent magnet focusing will be required. In other ranges, these tubes are on the market. At UHF frequencies, standard tube or transistor circuits may be suitable. Suggested receiver specifications are detailed in the task outlines under 21 c.

E. Data Analysis and Recording

Power consumption and weight considerations demand maximum simplification of analysis and storage processes to be performed in the satellite. Satellite analysis should be limited to essentially an encoding process with recorder or storage requirements being limited to multiple channel, narrow bandwidth, e.g., 10 kc/s. Requirements for the data analysis equipment are described briefly in the task outlines.

F. Telemetering Equipment

The telemetering system will make use of present standards and techniques. No major technical problems exist here and no minimum specifications are required at this stage of development.

G. Physical Environment

All estimates and calculations have been made on the basis of existing and predicted knowledge and are all subject to modification by projected experiments.

Tab 1 - General Design Specification (cont.)

1. Temperature - The use of suitable surface treatments will provide an average temperature environment compatible with existing off-the-shelf components that meet JAN specifications. This surface treatment, however, will have to be examined to insure the applicability to satellite vehicle components. Consideration shall be given to the internal heat dissapation of the equipment. Cooling might be accomplished by utilizing the vehicle as a heat sink. In addition, some means of protection must be provided to protect the equipment from the temperature variations encountered during ascent and passage from earth shadow to full sunlight during the orbit.

Approved for Release: 2017/08/17 C05099740

VUITH

2. Radiation Damage - In the Pioneer system, operating for a limited period because of power supply limitations, damage produced by cosmic radiation will be negligible. Incorporation of radio-isotope or nuclear power supplies will require either adequate shielding for use of existing components or the development of special radiation-resistant components.

3. Meteor Damage - For even the short operating life of the Pioneer system, it is not practical to use a pressurized vehicle since an operating time of 100 hours is predicted with a 100 to 1 probability of puncture by meteors of magnitude 12 and larger. However, with the skin considered as a shield, equipment damage would be negligible for the Pioneer, the Advanced, and the Surveillance Systems. Micrometeorite erosion will be encountered during orbit. This will have the effect of abrading and wearing away of exposed surfaces and may have a deleterious effect on exposed equipment.

4. Reliability - Airborne equipments of this subsystem will be tested in simulated environments sufficiently to establish reliability of operation under expected launching and orbit conditions. In addition, the tests will be made whenever possible in a radiation field corresponding to that anticipated from the use of radio-isotope and nuclear auxiliary power sources. In order to achieve maximum reliability, any necessary increase in equipment complexity shall be accomplished, when practicable, at the ground station.

-60 }	LE LI) E N	Tić	1
001	11 17	at hand the	1 17	4.